

VOL 1 : Jan – Mar 2016

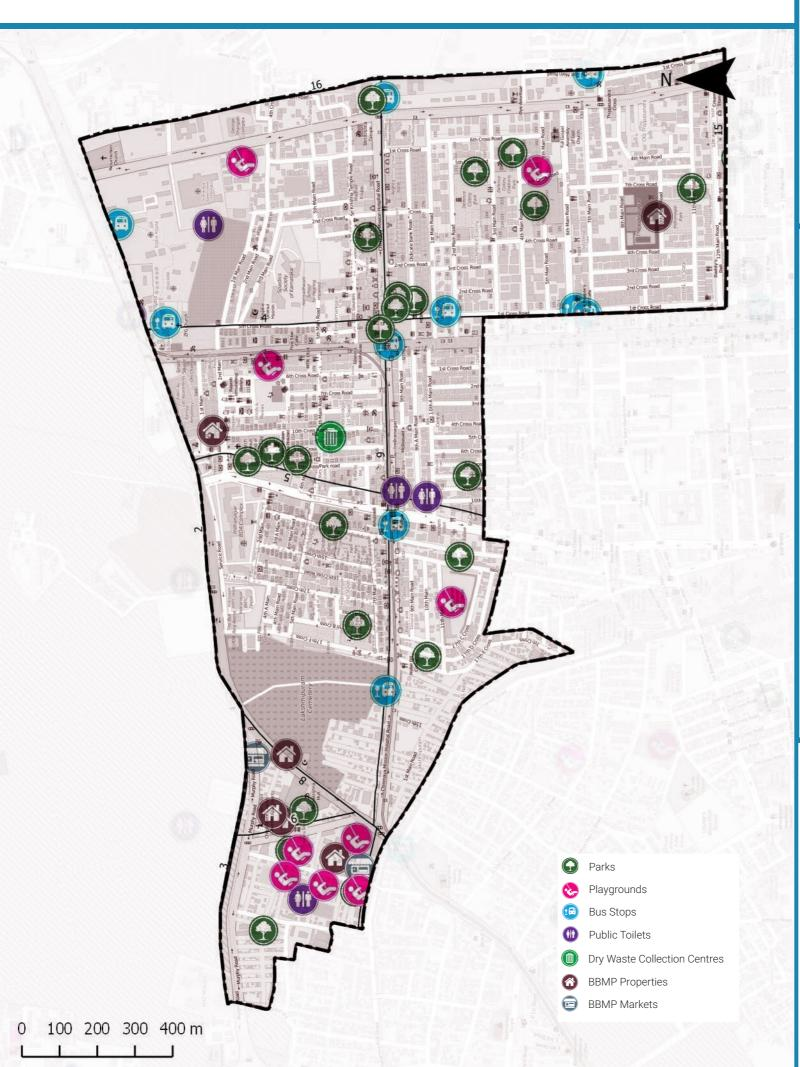
Hoysala Nagar WARD PERFORMANCE REPORT

• WARD: 80

Councillor: Anand Kumar S



SECTION 1 : WHAT CIVIC FACILITIES CAN YOU ACCESS IN YOUR WARD?



ADMINISTRATION INFO

Sub Division	Jeevanbheema Nagar
Division	C.V.Raman Nagar
Zone	East
AC	C.V. Ramannagar (SC)
MLA	S. Raghu

WARD INFO

	Population	
		35,228
	Households	
		8,877
	Area	
		2.1 sq.km
A	Road Length	
		51 km
	- Arterial	4 km
	- Sub-arterial	1 km
	- Collector	3 km
	- Local	43 km

To DISCUSS

Civic Facility	No. of Units	Unserviced Area	Benchmark Applied
Parks and Playgrounds	26	0%	Each unit services
Bus Stops	10	1%	a radius of 500m*
Public Toilets	4	5%	Each unit services a radius of 800m*
Dry Waste Collection Centre (DWCC)	1	0%	1 DWCC mandated per ward**

*as per UDPFI guidelines 2014 **as per BBMP Integrated Solid Waste Management Policy

SECTION 2 : WHAT IS THE QUALITY OF LIFE AVAILABLE IN YOUR WARD?

N I STORES

2

1.0

Footpath Walkability

Pedestrian Crossing Availability

No score available
0% to 25%
25% to 50%

50% to 75%75% to 100%

🚷 Usable PC

🙆 Unusable PC

10 0 M

.....

17 11 10

100 200 300 400 m

0



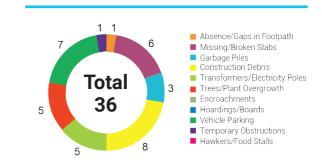
Total Footpath

17.9 km

Unwalkable km

4.8 km (27%)

Obstructions Found



To ACTION

2

» 4.8 km of Footpath need to be built/repaired and» 36 obstructions need to be cleared in your ward

The Street Performance Report (appended) has street-level listing of all obstructions with pictures.



Total Junctions

35

Unusable PCs

34 (97%)

Benchmark

1 Usable PC required at each Junction

What are usable PCs?

- Zebra crossings with working signals
- Subways (unlocked, well-lit)
- Pedestrian bridges (unlocked, well-lit)

PC Issues Found

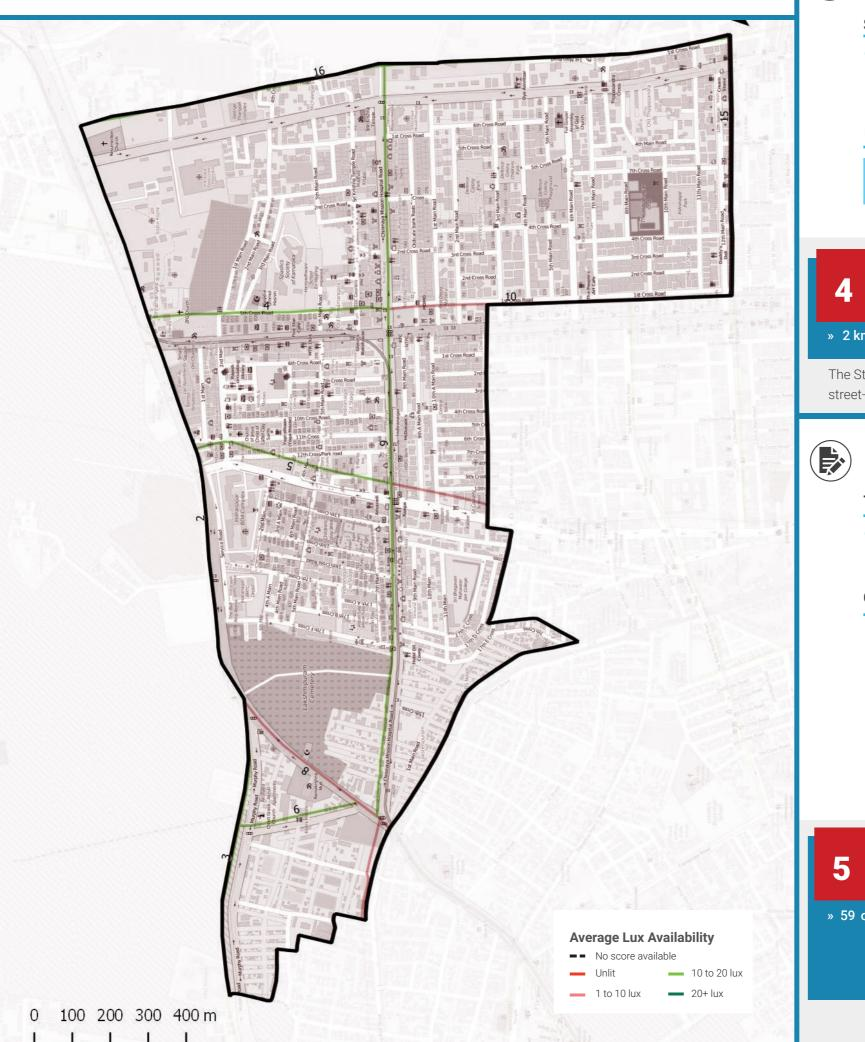


To ACTION

3

- 32 junctions need a crossing
- » 24 junctions need a signal installed

The Street Performance Report (appended) has street-level listing of all unusable PCs.



Streetlight Adequacy

Safety Benchmark

10 Lux

Ward Average Lux

Unsafely Lit kms



To ACTION

» 2 km of streets need better streelighting in your ward.

The Street Performance Report (appended) has street-level listing of lighting available.



Citizen Grievances

Total Complaints Open Complaints 109 59 **Complaint Type** 13 13 Roads and Footpaths Traffic and Road Safety **Total** Public Transport 3 Garbage 59 Sewage & Storm Water Drains Water Supply and Services 13 Others 15 2

To ACTION

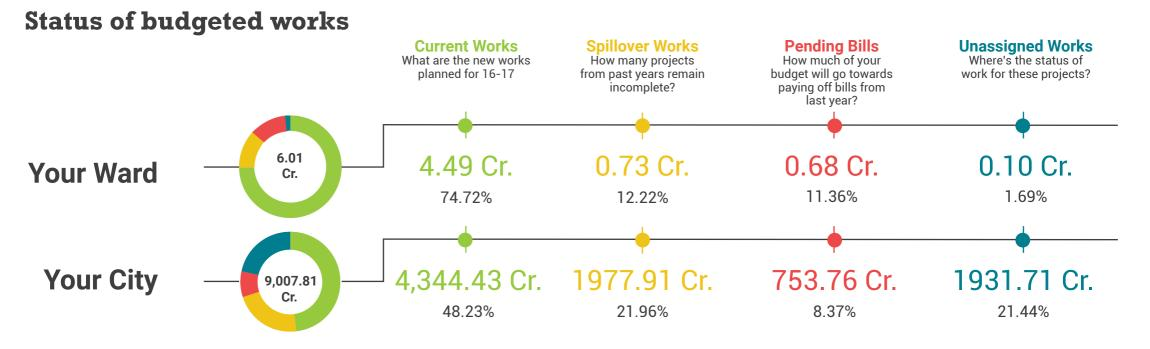
» 59 open complaints need to be closed in your ward.

SECTION 3 : WHAT IS THE BUDGET ALLOCATED FOR THE IMPROVEMENT OF YOUR WARD?

BBMP WARD BUDGET BRIEF 2016-17

Your City Budget	Your Ward Budget	Othe	r budgets	available (to you
(in Rs. Crores)	(in Rs. Crores)		Funds for your AC	Funds for your Zone	General Funds
		Amount (in Rs. Crores)	0.71	2.97	5348.90
9,007.81	6.01	No. of Works	7	22	521
Areas of budget all	ocations				
+ 🔬 +	+ 🔁 +	+	+	+	= Total

						•		- IVlai
Roads	Pedestrian Infra	Recreational Amenities	Sanitation	Solid Waste Management	Community Infra and Services	Unallocated + Other Works	Administrative Expenses	
Percenta	age (%)							
37.15	45.50	4.79	0.37	0.00	2.88	8.64	0.67	100
Your Wa	rd Budget 2016-17	(in Rs. Crores)						
2.23	2.74	0.29	0.02	0.00	0.17	0.52	0.04	6.01
Your Cit	y Budget 2016-17 (in Rs. Crores)						
1098.54	832.85	109.79	463.39	404.13	872.14	3395.16	1831.80	9,007.81



GLOSSARY

• Ward

An administrative division of a city that typically elects and is represented by a councillor or councillors. There are 198 wards in Bengaluru City, falling under the purview of the Assistant Engineer (AE), in each ward.

Sub Division

An administrative division, falling under the purview of the Assistant Executive Engineer (AEE). There are 60 Sub-divisions in Bengaluru City.

• Division

An administrative division, falling under the purview of the Executive Engineer (EE). There are 29 Divisions in Bengaluru City.

• Zone

An administrative division, falling under the purview of the Chief Engineer (CE). There are 8 Zones in Bengaluru City.

Civic Facilities

The assets/facilities that BBMP by notification is directly or indirectly (by contract) responsible for, are called civic facilities.

Arterial Roads

An arterial road is a high-capacity urban road. These roads along with expressways, serve as the principal network for through traffic flows. They generally service significant travel within the city between central business districts and outlying residential areas or between major suburban centres.

Sub-arterial Roads

Sub-arterial roads are similar to arterial roads, but carry less of the through-traffic. They perform the function of a principal carrier of traffic to, through and around major facilities (eg: major shopping centres, town centres, major business and/or industrial areas, large educational establishments etc.)

Collector Roads

Collector roads collect traffic from local roads and feed it to the arterial and sub-arterial roads or vice-versa. They are generally located in residential neighbourhoods and small industrial or market areas.

Local Roads

Local roads are intended primarily to provide access to abutting properties and normally don't carry high volumes of traffic. Majority of trips in urban areas either originate from or terminate on these roads.

• Lux

Lux is the SI unit of illuminance, measuring luminous flux per unit area. Simply, it is the intensity of light, as perceived by the human eye, which hits or passes a surface.

Areas of budget allocations

- Roads: Projects targeted at the repair or improvement of existing roads, construction of new roads and large infrastructure projects such as flyovers and underpasses, and parking spaces.
- Pedestrian Infra: Basic conveniences provided for pedestrians such as footpaths, streetlighting on the footpath, speed breakers, and crossings.
- Recreational Amenities: Public infrastructure that citizens can use for leisure activities such as parks, playgrounds and stadiums.
- **Sanitation:** Projects to provide the citizens basic levels of hygiene and sanitation such as public toilets, storm water drains and flood management.
- Solid Waste Management: Projects addressing the solid waste collection, transportation, treatment and disposal.
- Community Infra and Services: Community infrastructure is a broad term encompassing all the infrastructural projects that have a necessary civic function. These range from works to improve or build council buildings and ward offices, abattoir and animal incinerators, commercial complexes and markets and educational institutions.
- Unallocated + Other Works: These are mainly funds that are not specifically allocated to any particular project type.
- Administrative Expenses: Expenses that are incurred in the day to day functioning of BBMP, such as salaries and allowances, or for special occasions such as ceremonies, or contingency expenses.

No. of works budgeted in your ward: 49 Allocation for works in your ward: 6.01 Cr.

List of Budgeted Work

SI. No.	Status of work	Payment Code	Work description	Category	2016-17 Total (in Lakhs.)
1	Current Works	P1771	Zone Works - POW Works (Ward wise maintenance per Ward Rs.10 lakhs)	Pedestrian Infrastructure, Roads	234.85
2	Current Works	P3075	Special Comprehensive Development Works in Bangalore city (Bangalore city incharge Minister's Discretionary Grants)	Pedestrian Infrastructure, Roads	126.26
3	Current Works	P0029	Street Lighting Charges	Pedestrian Infrastructure	30.30
4	Current Works	P0088	Maintenance & Management of Parks on Contract	Recreational Amenities	22.15
5	Current Works	P1802	Water Supply (Annually for Maintenance and Repairs per ward Rs.20 lakhs)	Unallocated & Other Works	18.71
6	Current Works	P0300	M & R to Street Lights - Replacement of Burnt Bulbs etc. (Package)	Pedestrian Infrastructure	11.87
7	Current Works	P0462	M & R of BBMP Markets Buildings	Community Infrastructure & Services	2.13
8	Current Works	P0979	M & R of Hospitals, Maternity Homes, Dispensary & Doctors Qtrs / Clinical Laboratories	Community Infrastructure & Services	1.92
9	Current Works	P0299	Drilling & Maintenance of Borewells, Pumpsets & Pipe lines, Erection & Installation maintenance only	Recreational Amenities	0.86
10	Current Works	P3128	Construction of shelter to open area in Kurubarahalli Pipeline	Roads	0.18
11	Current Works	P1885	Purchase of Inputs for Parks maintained by BBMP & Inputs for Indoor gardening	Recreational Amenities	0.07
12	Pending Bills	P1771	Zone Works - POW Works (Ward wise maintenance per Ward Rs.10 lakhs)	Pedestrian Infrastructure, Roads	45.45
13	Pending Bills	P1802	Water Supply (Annually for Maintenance and Repairs per ward Rs.20 lakhs)	Unallocated & Other Works	11.34
14	Pending Bills	P0300	M & R to Street Lights - Replacement of Burnt Bulbs etc. (Package)	Pedestrian Infrastructure	2.58
15	Pending Bills	P0462	M & R of BBMP Markets Buildings	Community Infrastructure & Services	2.31
16	Pending Bills	P0979	M & R of Hospitals, Maternity Homes, Dispensary & Doctors Qtrs / Clinical Laboratories	Community Infrastructure & Services	1.98

17	Pending Bills	P1828	Provision of Additional Fittings Streetlights (Old Ward Rs.1 Lakhs, New Ward Rs.2 Lakhs)	Pedestrian Infrastructure	1.06
18	Pending Bills	P3075	Special Comprehensive Development Works in Bangalore city (Bangalore city incharge Minister's Discretionary Grants)	Pedestrian Infrastructure, Roads	1.75
19	Pending Bills	P0488	Construction & Improvements to (Existing, Shifting & Upgradation of Urinals Toilets & Dhobi ghat)	Sanitation	0.84
20	Pending Bills	P1808	Construction of Ward Offices	Community Infrastructure & Services	0.80
21	Pending Bills	P2181	Construction of New Markets & Development of Old Markets under PPP Model	Community Infrastructure & Services	0.17
22	Pending Bills	P1543	CDP of Playgrounds	Recreational Amenities	0.06
23	Spillover Works	P1802	Water Supply (Annually for Maintenance and Repairs per ward Rs.20 lakhs)	Unallocated & Other Works	21.91
24	Spillover Works	P1771	Zone Works - POW Works (Ward wise maintenance per Ward Rs.10 lakhs)	Pedestrian Infrastructure, Roads	37.88
25	Spillover Works	P0088	Maintenance & Management of Parks on Contract	Recreational Amenities	5.34
26	Spillover Works	P0300	M & R to Street Lights - Replacement of Burnt Bulbs etc. (Package)	Pedestrian Infrastructure	4.55
27	Spillover Works	P0488	Construction & Improvements to (Existing, Shifting & Upgradation of Urinals Toilets & Dhobi ghat)	Sanitation	1.37
28	Spillover Works	P0462	M & R of BBMP Markets Buildings	Community Infrastructure & Services	0.89
29	Spillover Works	P0979	M & R of Hospitals, Maternity Homes, Dispensary & Doctors Qtrs / Clinical Laboratories	Community Infrastructure & Services	0.77
30	Spillover Works	P1808	Construction of Ward Offices	Community Infrastructure & Services	0.51
31	Spillover Works	P3075	Special Comprehensive Development Works in Bangalore city (Bangalore city incharge Minister's Discretionary Grants)	Pedestrian Infrastructure, Roads	0.27
32	Spillover Works	P1828	Provision of Additional Fittings Streetlights (Old Ward Rs.1 Lakhs, New Ward Rs.2 Lakhs)	Pedestrian Infrastructure	0.01
33	Unassigned works	P2260	Discretionary Medical Relief Grants by Corporators (Rs. 2 Lakhs per ward)	Administrative	4.00
34	Unassigned works	P0462	M & R of BBMP Markets Buildings	Community Infrastructure & Services	2.13
35	Unassigned Works	P1824	Post natal care kids for deliveries in BBMP Hospitals (Thayi madilu kits)	Community Infrastructure & Services	1.92

36	Unassigned works	P3134	ANGALA Encouragement of Gra-meena Kridegalu each ward Rs.1.00 Lakhs	Community Infrastructure & Services	1.01
37	Unassigned Works	P0510	Purchase of Medicines & other Accessories and Telemedicine facility in BBMP Hospitals (Rs. 25 Lakhs)	Community Infrastructure & Services	0.54
38	Unassigned Works	P3129	Finance assistance to Lions Club West Traust	Community Infrastructure & Services	0.25
39	Unassigned Works	P0973	Lighting of Parks, Toilet Amenities	Recreational Amenities	0.33
40	Unassigned Works	P2168	Upgradation of 29 Health Centers	Community Infrastructure & Services	-
41	Unassigned Works	P2187	Development of approach roads to international Airport Road	Roads	-